

Data Details Drawn by: PM Project:

Aerial Location Map

 Camera
 Nikon D600
 Easting
 312416
 Title:

 Date
 24.10.24 - 11.20
 Northing
 355803
 VP10A I

 View height
 1.65 m AGL
 Direction
 10°

 Field of View
 65°
 Distance
 65 m

VP10A Drumlin Road - Long View Existing View Data Details Drawn by: PM

Projection: Irish Grid Checked: SA

Data Source: RPS 2025 Job Ref: NI 2702

Status: Issued Date: February 2025

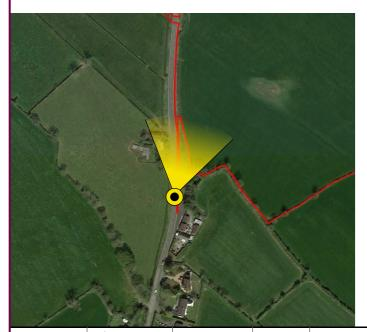
Tripod location image

Magheralin Solar Farm









Aerial Location Map

 Camera
 Nikon D600
 Easting
 312416
 Titl

 Date
 24.10.24 - 11.20
 Northing
 355803

 View height
 1.65 m AGL
 Direction
 10°

 Field of View
 65°
 Distance
 65 m

VP10A Drumlin Road - Long View Proposed View - Panels Only

Data Details Drawn by: PM

Projection: Irish Grid Checked: SA

Data Source: RPS 2025 Job Ref: NI 2702

Status: Issued Date: February 2025

Project:

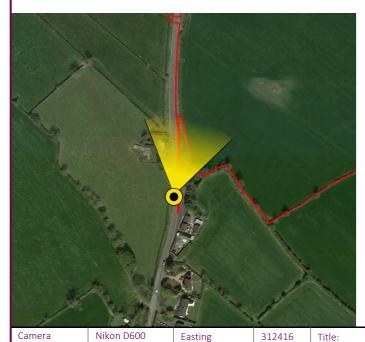
Magheralin Solar Farm

Tripod location image

rent:









Aerial Location Map

CameraNikon D600Easting312416Title:Date24.10.24 - 11.20Northing355803View height1.65 m AGLDirection10°Proposed View - Day 1Field of View65°Distance65 m

Data Details	Drawn by:	PM
Projection: Irish Grid	Checked:	SA
Data Source: RPS 2025	Job Ref:	NI 2702
Status: Issued	Date:	February 2025

Tripod location image

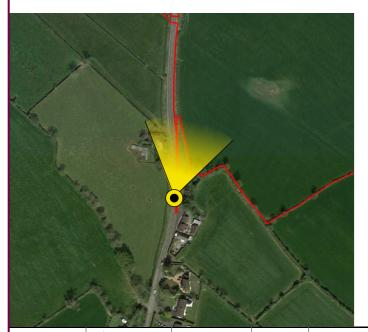
Project:

Magheralin Solar Farm









Aerial Location Map

Camera 312416 24.10.24 - 11.20 355803 Northing View height 1.65 m AGL 10° Direction Field of View Distance 65 m

VP10A Drumlin Road - Long View Proposed View at Year 10

Data Details Drawn by: Project: Projection: Irish Grid Data Source: RPS 2025 Job Ref: NI 2702 Date: February 2025

Magheralin Solar Farm

Tripod location image

res

